

Drinking Water Source Protection Program (DWSP2)

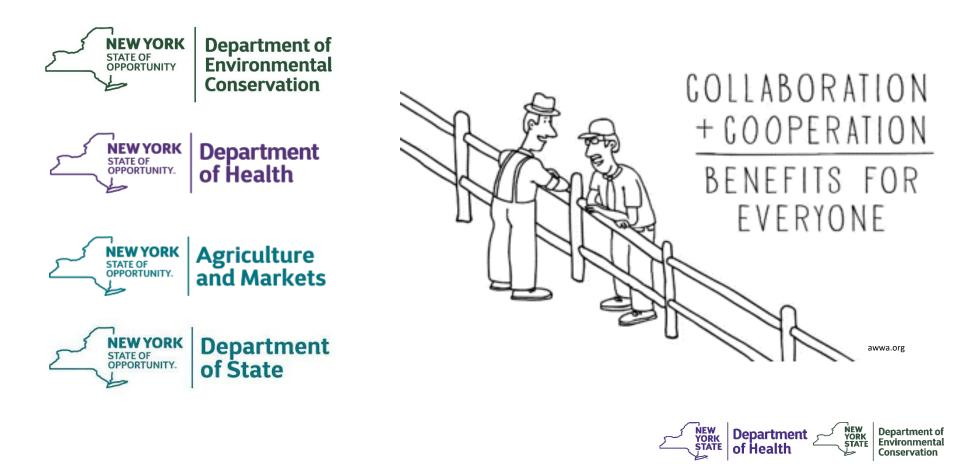
Next-generation Focus on Protection

Stephanie Facchine 04/25/2022

Next Generation Focus: Going from Assessment → Protection







Benefits to My Community

- Protect public health
- Avoid preventable drinking water treatment costs
- Increase community confidence
- Create long-lasting partnerships
- Utilize a broad array of existing funding sources
- Save time in the long run



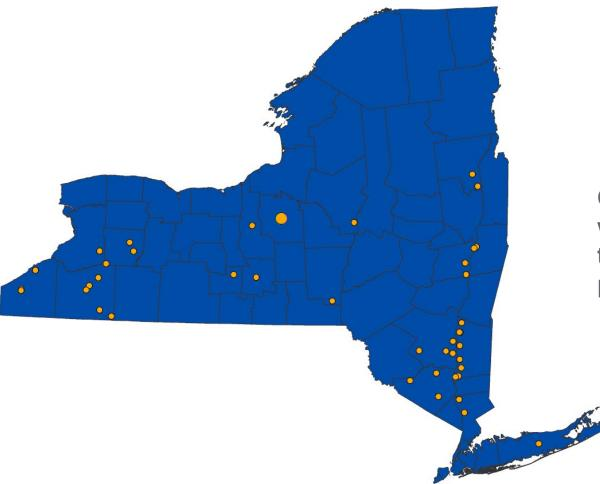


We can help

- Free technical assistance
- Flexible schedule
- Updated or new DWSP2 map
- Complete inventory of potential contaminant sources and land use
- Thorough list of implementation actions
- Complements and supports other programs
- May improve likelihood of receiving state funding







Over 35 communities working with a DWSP2 technical assistance provider

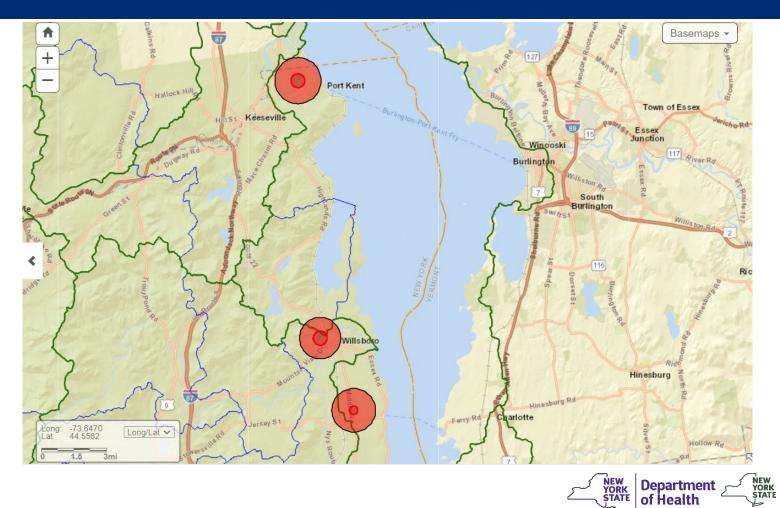
> NEW YORK STATE

Department ∠ of Health



NEW YORK STATE Department of Environmental

Conservation



7

Department of Environmental Conservation

Framework's Key Components

1. Stakeholder Group

1.1 Form a Stakeholder Group

1.2 Establish Goals and Formulate a Vision

2. Drinking Water Source Assessment

2.1 Develop an Overview of the Water System

2.2 Prepare a Drinking Water Source Protection Map

2.3 Create a Potential Contaminant Source Inventory

3. Protection and Implementation Strategies

3.1 Identify Protection and Management Methods

3.2 Develop an Implementation Timeline

4. Progression and Maintenance

4.1 Designate a Plan Management Team





1.1 Stakeholder Group

- Guide development and implementation
- Bring diverse stakeholders together





1.2 Establish Goals and Formulate a Vision

- Align priorities and resources
- A "Call to Action" from the community





2.1 Develop an Overview of the Water System

- A general water system overview
 - Water quality summary
 - Water quantity summary
- Used to select appropriate methods to delineate drinking water source protection areas

OVERVIEW	





2.2 Prepare the Drinking Water Source Protection Map

- Map the drinking water source
- Delineate drinking water source protection areas
- Populate map with potential contaminant sources
- Add local land use and land cover data

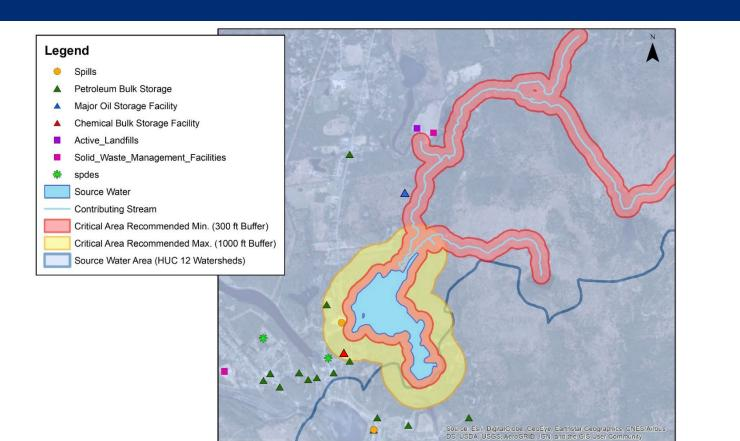


2.3 Create a Potential Contaminant Source (PCS) Inventory

- Bulk Storage
- Waste Management and Disposal
- Contamination Sites or Incidents
- Mineral Extraction Sites
- Transportation
- Agriculture
- Residential Sources
- Conveyances and Pipelines
- Other







0 0.25 0.5 1 Miles



3.1 Identify Protection Methods

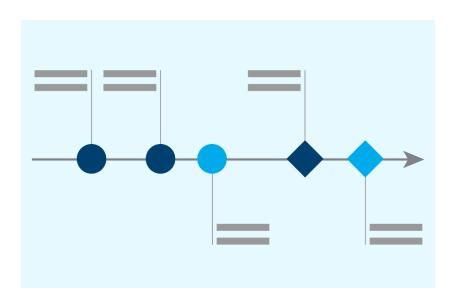
- 1. Land Use Tools and Methods
 - a. Regulatory
 - b. Non-regulatory
- 2. Monitoring and Reporting
- 3. Outreach and Education





3.2 Develop an Implementation Timeline

- 1. Priority Issue
- 2. Goals
- 3. Protection/Management Methods
- 4. Costs and Potential Funding Mechanisms
- 5. Project Leaders/Partnerships Needed
- 6. Implementation Timing/Schedule
- 7. Steps





4.1 Designate a Plan Management Team

- The community should designate a Plan Management Team
- The Plan Management team should:
 - Share progress reports
 - Review and share the plan
 - Create a revision schedule





Where to go for more information

- Learn more about DWSP2, visit: <u>https://www.dec.ny.gov/chemical/115250.html</u>
- Learn more about WQIP, visit <u>https://www.dec.ny.gov/pubs/4774.html</u>
- Sign-up for the DWSP2 Newsletter: <u>https://public.govdelivery.com/accounts/NYSDEC/sub</u> <u>scriber/new?topic_id=NYSDEC_154</u>
- Join MakingWaves: <u>https://www.dec.ny.gov/public/51</u>
 <u>547.html</u>



Thank you

Stephanie Facchine, Source Water Assessment & Protection Program NYS DOH, <u>Stephanie.Facchine@health.ny.gov</u>

Haley Gallo, Source Water Assessment & Protection Program NYS DOH, <u>Haley.Gallo@health.ny.gov</u>





